PUBLIC NOTICE

CHARLESTON DISTRICT, CORPS OF ENGINEERS 69A Hagood Avenue Charleston, South Carolina 29403-5107

REGULATORY DIVISION Refer to: P/N SAC-2017-00350

September 10, 2018

Pursuant to Section 10 of the Rivers and Harbors Act (33 U.S.C. 403) and Sections 401 and 404 of the Clean Water Act (33 U.S.C. 1341), the proposed Canadys Mitigation Bank Prospectus has been submitted to the Department of the Army (Corps) and the South Carolina Interagency Review Team (IRT) by

SABINE & WATERS, INC ATTENTION: MR. KEN SMOAK P.O. BOX 1072 SUMMERVILLE, SC 29483

for a proposal to establish and operate a wetland mitigation bank that is adjacent to the

EDISTO RIVER

at a location approximately 0.5 miles North of Canadys, SC. The property is located west of SC Hwy 15 S between powerline Road and the Edisto River, in Dorchester County, South Carolina (Latitude: N 33.083651°, Longitude: W -80.632077°), Canadys and Saint George SW U.S. Geological Service Quadrangle sheets.

In order to give all interested parties an opportunity to express their views

NOTICE

is hereby given that written statements regarding the proposed work will be received by the Corps until

30 days from the Date of this Notice,

from those interested in the activity and whose interests may be affected by the proposed work.

The proposed project consists of establishing a freshwater wetland mitigation bank in the Edisto watershed (8-digit Hydrologic Unit Code 03050206) located in the Level III Southeastern Plains Ecoregion. The proposed 430-acre mitigation site includes approximately 338 acres of freshwater wetlands.

The proposal is to preserve 162 acres of bottomland hardwood floodplain wetlands along 10,500 linear feet of the Edisto River. In addition, 268 acres of freshwater wetlands will be enhanced by removal of roads and bedded pines and re-planting native bottomland hardwood species. Once the mitigation work is complete, the bank sponsor proposes to monitor the mitigation site to ensure that the restoration areas are performing as expected and meeting the necessary performance standards. The bank sponsor, using a conservation easement, will protect the mitigation bank site.

NOTE: This public notice and associated plans are available on the Corps' website at: http://www.sac.usace.army.mil/Missions/Regulatory/PublicNotices.

Also, according to the Prospectus, the proposed mitigation bank will provide in-kind compensatory mitigation for authorized impacts to aquatic resources located within the Upper Coastal Plain ecoregion as shown on the attached Service Area Map. The work required to complete the proposed activities on the mitigation site may be authorized under Nationwide Permit #27 after reviews by the Corps, the South Carolina Department of Health and Environmental Control, and the Interagency Review Team.

The District Engineer has concluded that the discharges associated with this project, both direct and indirect, should be reviewed by the South Carolina Department of Health and Environmental Control in accordance with provisions of Section 401 of the Clean Water Act. As such, this notice constitutes a request, on behalf of the applicant, for certification that this project will comply with applicable effluent limitations and water quality standards (Section 401 of the Clean Water Act). The applicant is hereby advised that supplemental information may be required by the State to facilitate the review.

This notice initiates the Essential Fish Habitat (EFH) consultation requirements of the Magnuson-Stevens Fishery Conservation and Management Act. Implementation of the proposed project will not impact estuarine substrates and emergent wetlands utilized by various life stages of species comprising the shrimp and snapper-grouper management complexes. The District Engineer's initial determination is that the proposed mitigation bank actions would not have a substantial adverse impact on EFH or fisheries managed by the South Atlantic Fishery Management Council and the National Marine Fisheries Service (NMFS). Our final determination relative to project impacts is subject to review by and coordination with the NMFS.

Pursuant to the Section 7 of the Endangered Species Act of 1973 (as amended), the Corps has reviewed the project area, examined all information provided by the applicant, and the District Engineer has determined, based on the most recently available information that the project will have <u>no effect</u> on any Federally endangered, threatened, or proposed species and will not result in the destruction or adverse modification of designated or proposed critical habitat. This public notice serves as a request to the U.S. Fish and Wildlife Service and the National Marine Fisheries Service for any additional information they may have on whether any listed or proposed endangered or threatened species or designated or proposed critical habitat may be present in the area which would be affected by the activity.

Pursuant to Section 106 of the National Historic Preservation Act (NHPA), this public notice also constitutes a request to Indian Tribes to notify the District Engineer of any historic properties of religious and cultural significance to them that may be affected by the proposed undertaking.

In accordance with Section 106 of the NHPA, the District Engineer has consulted South Carolina ArchSite (GIS), for the presence or absence of historic properties (as defined in 36 C.F.R. 800.16)(I)(1)), and has initially determined that no historic properties are present; therefore, there will be no effect on historic properties. To ensure that other historic properties that the District Engineer is not aware of are not overlooked, this public notice also serves as a request to the State Historic Preservation Office and any other interested parties to provide any information they may have with regard to historic properties. This public notice serves as a request for concurrence within 30 days from the SHPO (and/or Tribal Historic Preservation Officer).

The District Engineer's final eligibility and effect determination will be based upon coordination with the SHPO and/or THPO, as appropriate and required and with full consideration given to the proposed undertaking's potential direct and indirect effects on historic properties within the Corps-identified permit area.

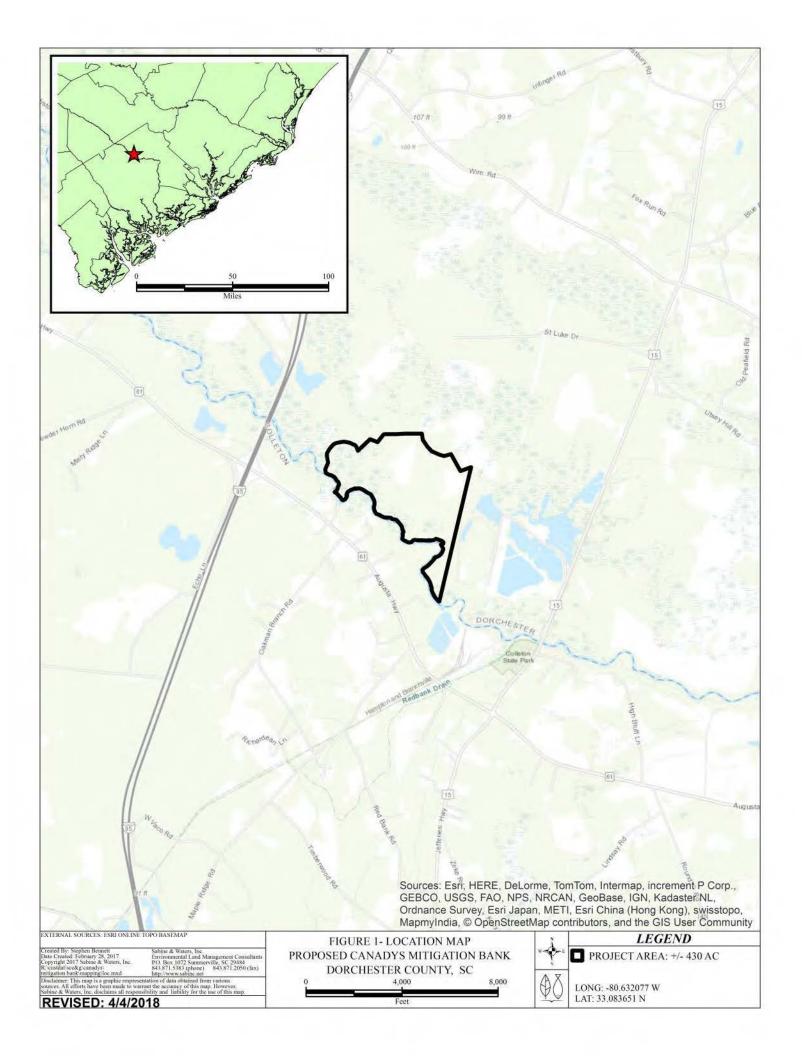
Any person may request, in writing, within the comment period specified in this notice, that a public hearing be held to consider this application. Requests for a public hearing shall state, with particularity, the reasons for holding a public hearing.

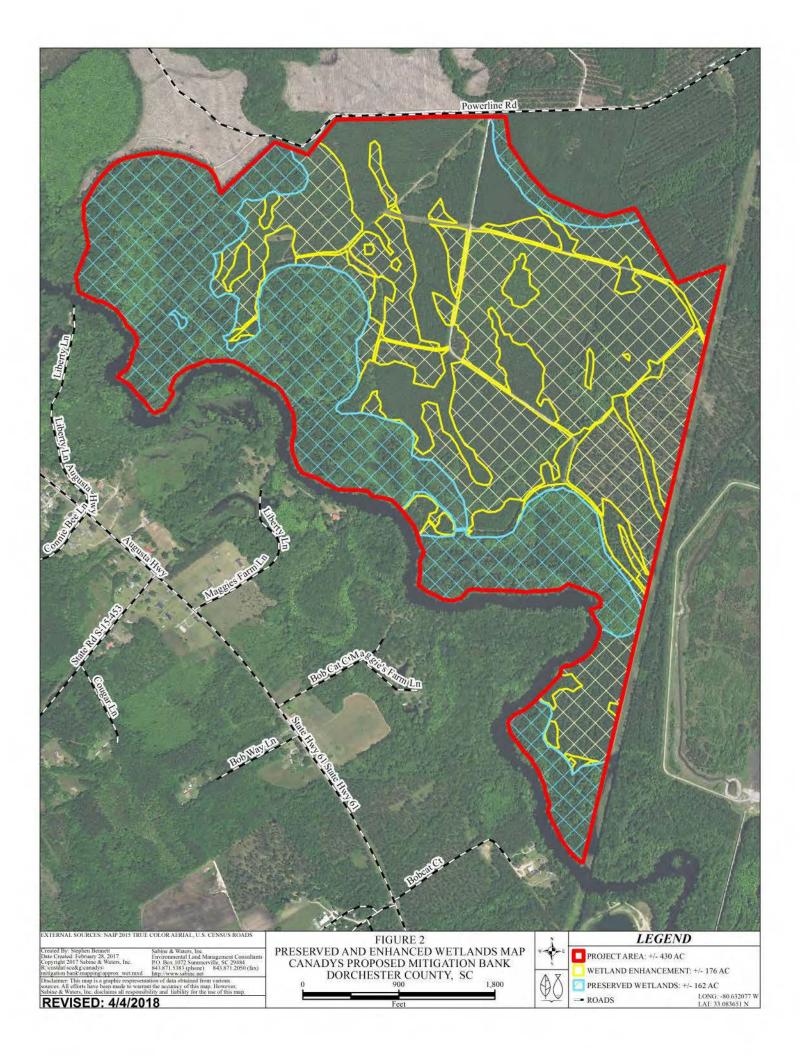
The decision whether to approve or deny the proposed mitigation bank will be based on an evaluation of the probable impact including cumulative impacts of the activity. All factors that may be relevant to the project will be considered, including the cumulative effects thereof; among those are conservation, economics, aesthetics, general environmental concerns, wetlands, historic properties, fish and wildlife values, flood hazards, flood plain values, land use, navigation, shoreline erosion and accretion, recreation, water supply and conservation, water quality, energy needs, safety, food and fiber production and, in general, the needs and welfare of the people.

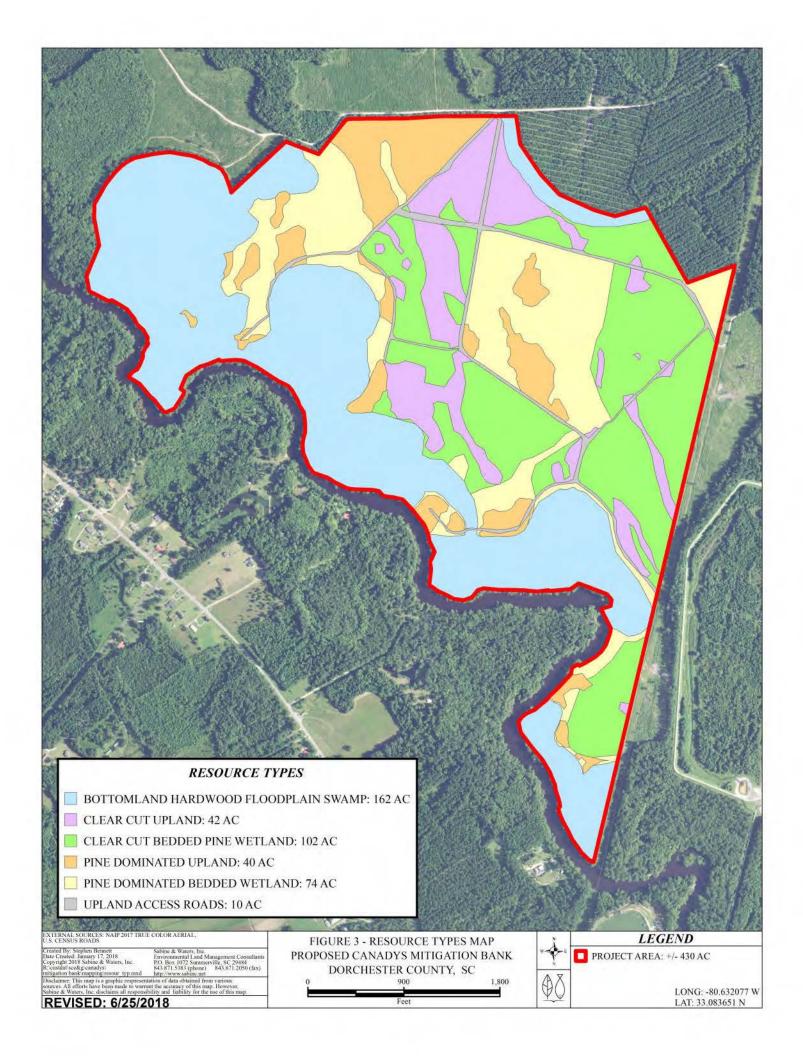
The Corps of Engineers is soliciting comments from the public; Federal, state, and local agencies and officials; Indian Tribes; and other interested parties in order to consider and evaluate the impacts of this activity. Any comments received will be considered by the Corps of Engineers to determine whether to approve or deny the proposed mitigation bank. To make this decision, comments are used to assess impacts on endangered species, historic properties, water quality, general environmental effects, and the other public interest factors listed above. Comments are used in the preparation of an Environmental Assessment and/or an Environmental Impact Statement pursuant to the National Environmental Policy Act. Comments are also used to determine the need for a public hearing and to determine the overall public interest of the activity. **Please submit comments in writing, identifying the project of interest by public notice number, to the following address:**

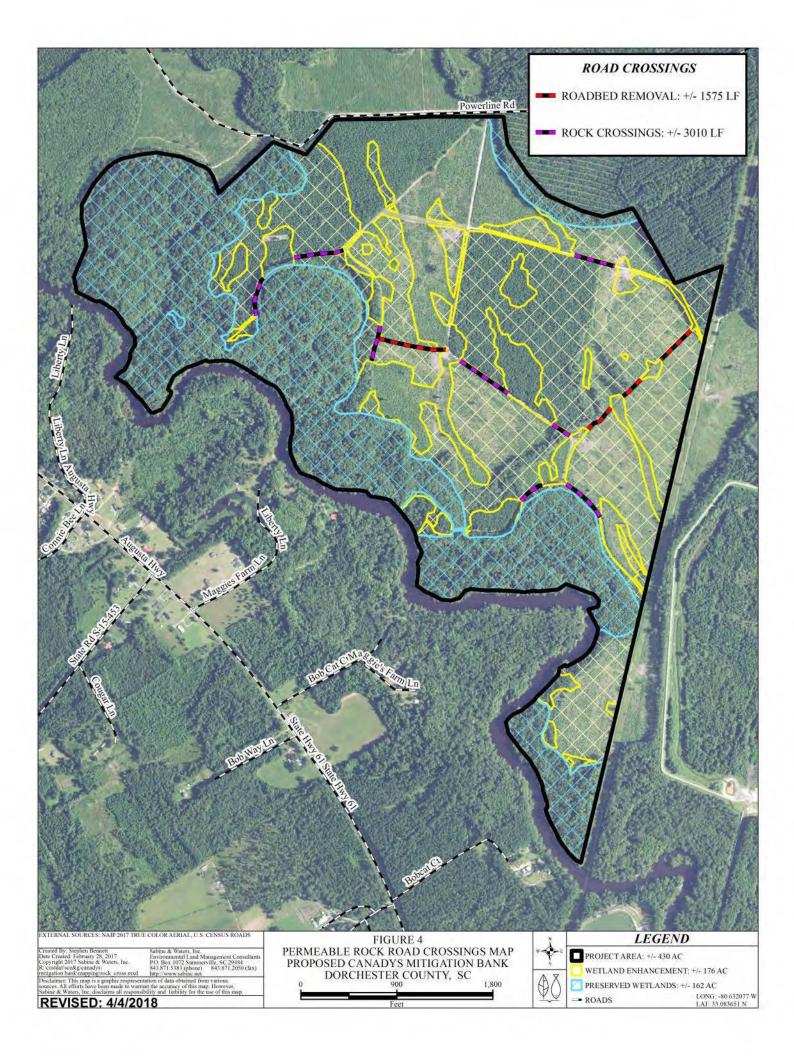
US Army Corps of Engineers Attention: Regulatory Division 69A Hagood Avenue Charleston, South Carolina 29403

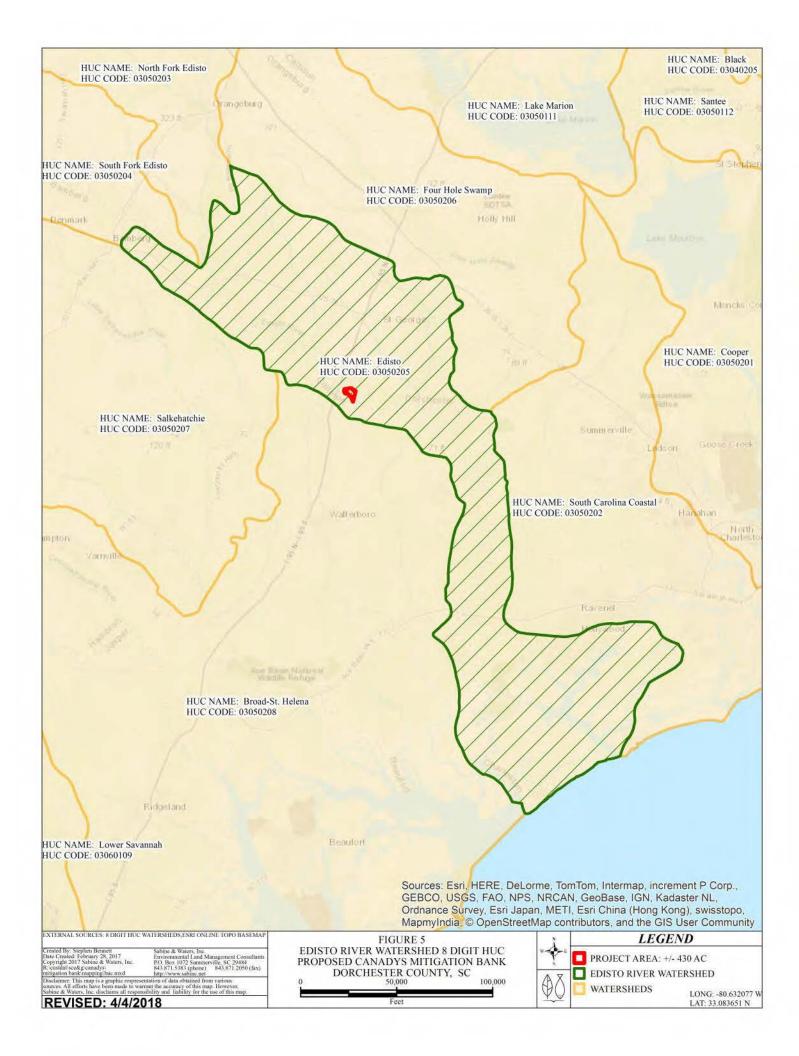
The Prospectus for the proposed mitigation bank is available for review by appointment between the hours of 9:00 am and 4:00 pm Monday through Friday at the address listed above. If there are any questions concerning the proposed mitigation bank or the information included in this public notice please contact David B. Wilson by e-mail at <u>david.b.wilson@usace.army.mil</u> or by telephone at 843-329-8044.

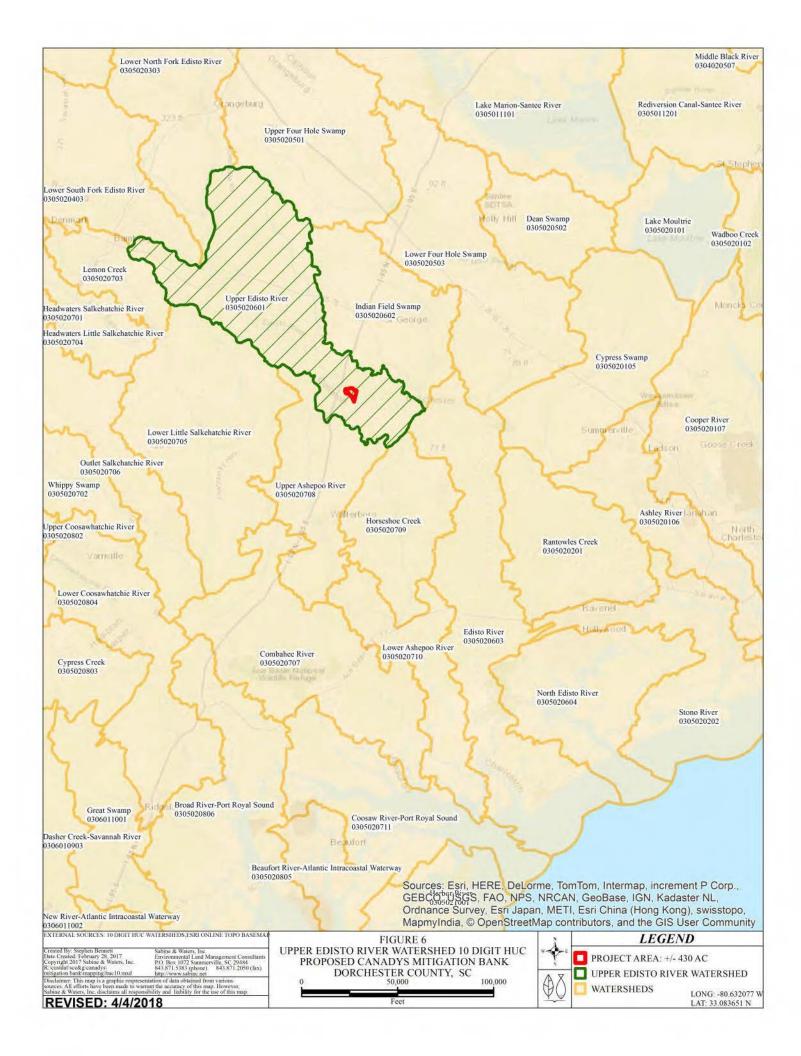


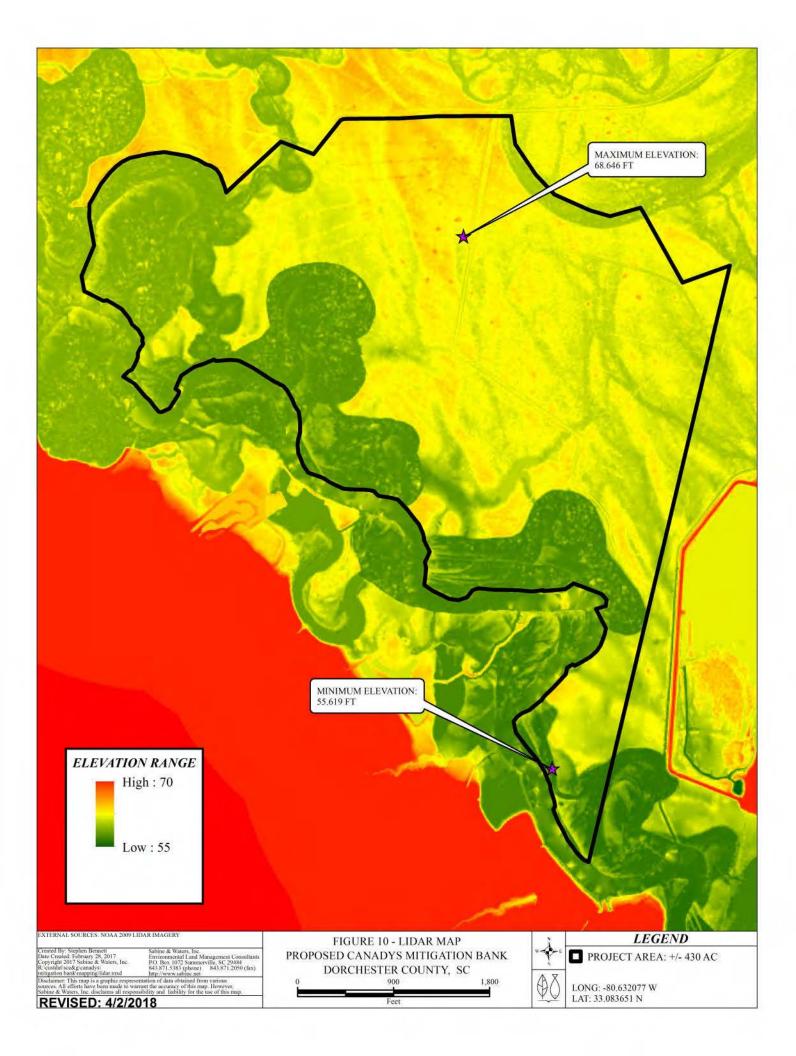


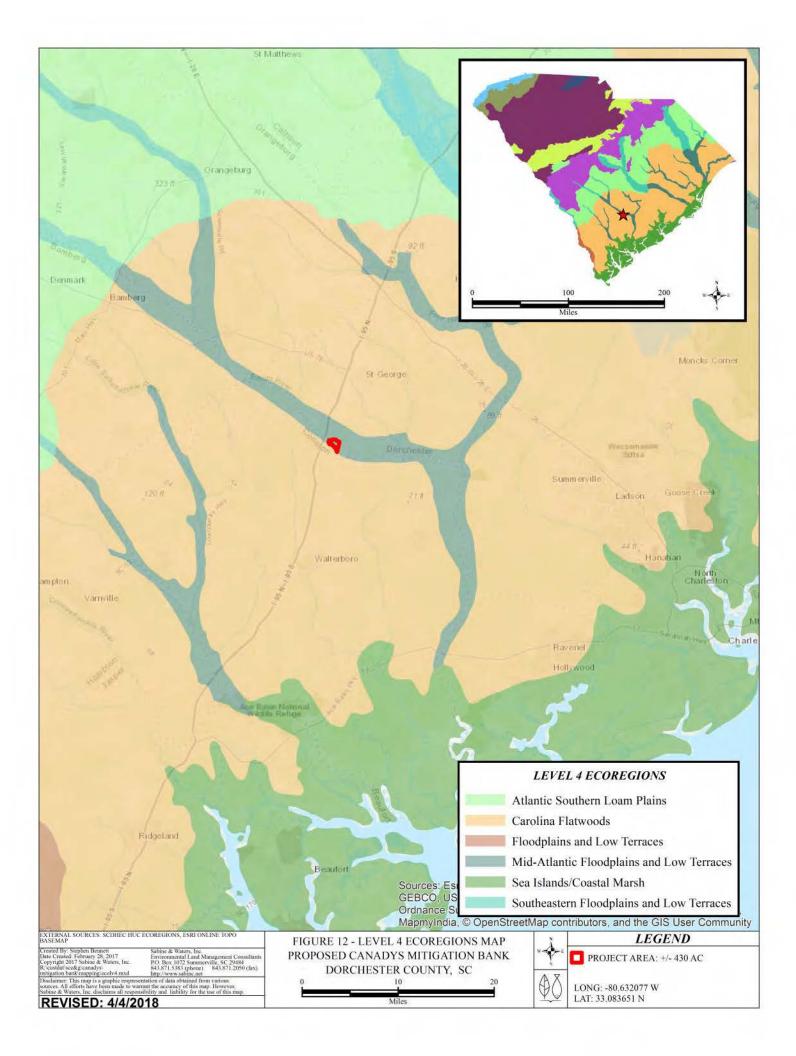


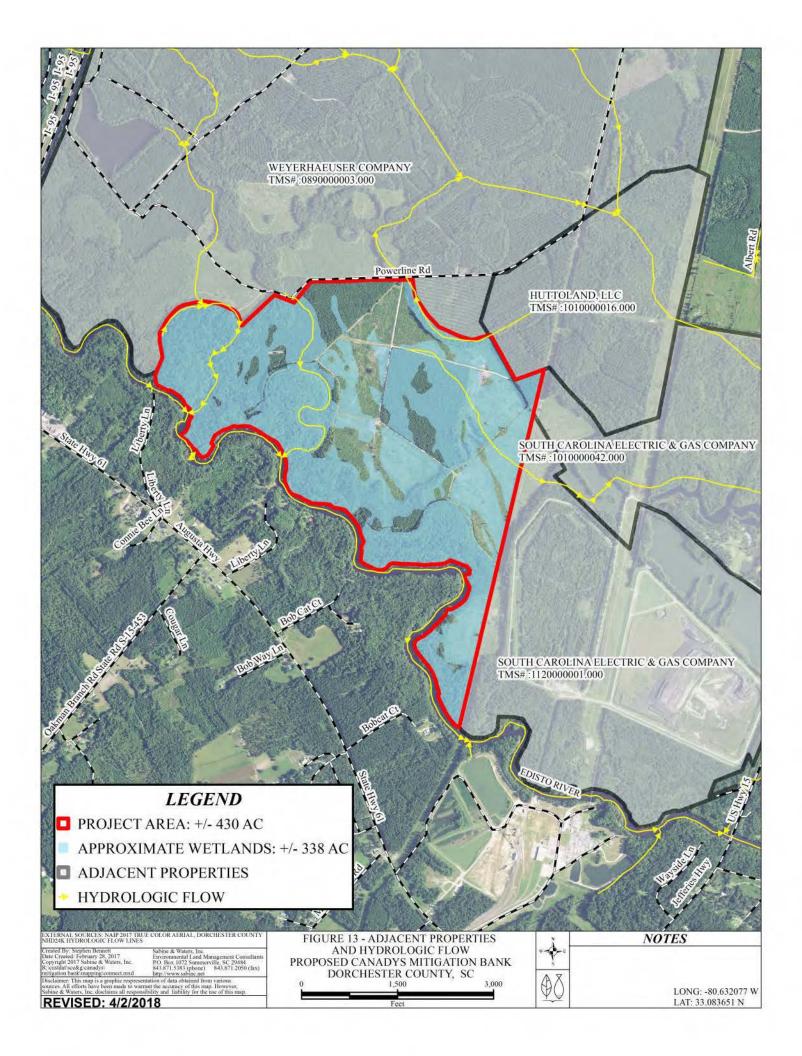


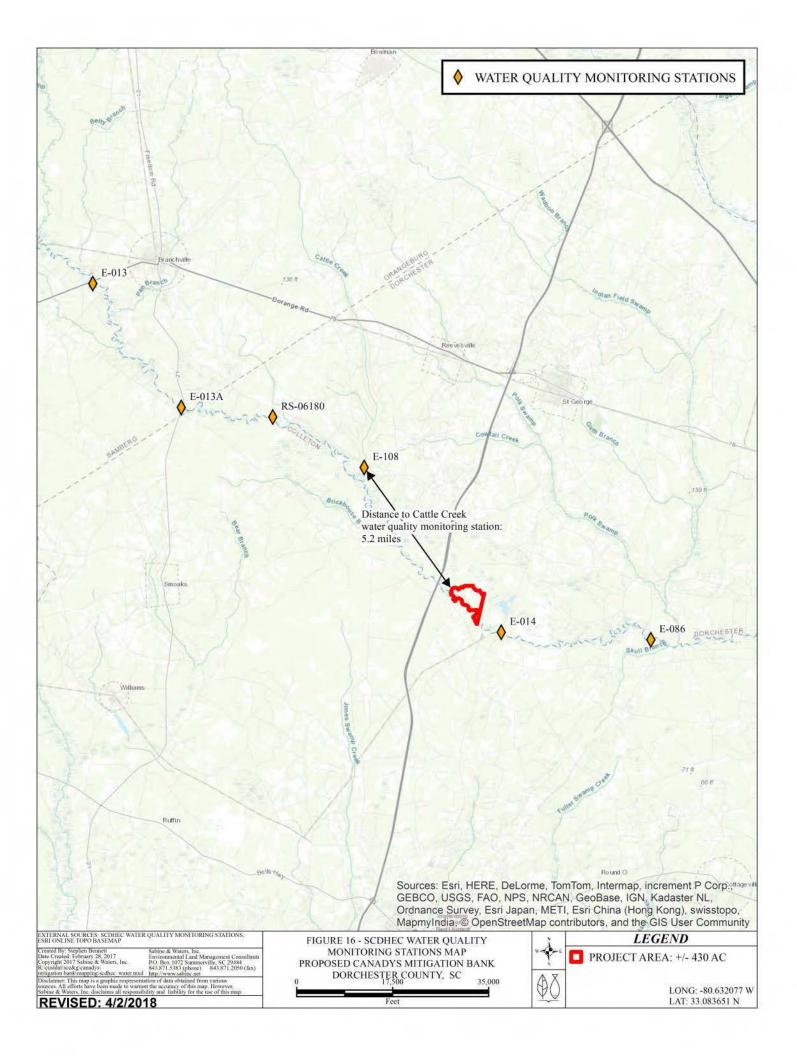














The second secon		Powerline	ne Rd		8
STAND 7	TPE	ACRES	5	2	
			V 1		
2 CLEAR CUT					
3 LONGLEAF PINE		43	A sealing V		Mar Star Star
4 LOBLOLLY PINE		43	Charles &		
5 MIXED PINE-HARDWOO	D	28		- AND	and straight
6 ACCESS ROADS		10	A STATISTICS		OF SHEETANK
			Same Shell		A SHORE WAS
EXTERNAL SOURCES: NAIP 2017 TRUE COLOR AERIAL, U.S. CENSUS ROADS			COLUMN STATES		CENTRAL CONTRACTOR
Created By: Stephen Bennett Sabine & Waters, Inc.	EICTIDE 30	CTANDC MAAD	N	1 1	GEND
[Date Created: January 17, 2018 Environmental Land Marsagement Conce	FIGURE 20 PROPOSED CANAD	- STANDS MAP YS MITIGATION BAI			GEND FA: +/- 430 AC
Created By Stephen Bennett Date Created: January 17, 2018 Copyright 2018 Sabine & Waters, Inc. Recussdarisee&gecanadys) mitigation bank inappingistands.mxd bittigation bank inappingistands.mxd bit	ultants PROPOSED CANAD			PROJECT AR	EA: +/- 430 AC
Cronted By: Stephen Bennett Date (Crated, Junnay 17, 2018) Environmental Land Management Cons Copyright 2018 Sabine & Waters, Inc. PO: Box 1072 Summerville, SC 29484 R.Custafdar/soekg/canday3 Katalon bank mapping/slands.mxd big://www.sabine.net Disclaimer: This inga is a graphic representation of data oblained from various sources. All efforts have been made to warmat the accuracy of this map. However, Sabine & Waters, Inc. disclaims and responsibility and labelily for the use of this map.	ultants PROPOSED CANAD	YS MITIGATION BAI ER COUNTY, SC	soo AX		

